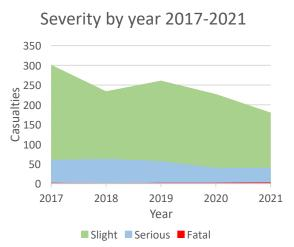
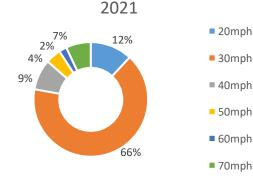
### Road Safety



#### 17% reduction in all casualties 2020 to 2021

### Proportion of Collisions by Speed Limit

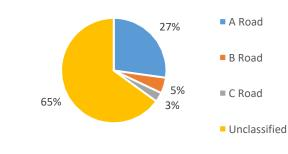


### Speed Limits in North Tyneside



There are 5 Cluster Sites in North Tyneside within the 3 year period 2019 - 2021 A Cluster Site is defined by more than 5 Collisions within a 50m radius

### Collisions by Road Type 2021



### Sustainable Travel

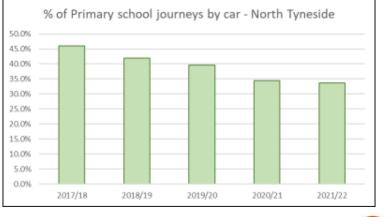
Go Smarter has delivered 23 activities in 17 schools, collecting data from 29. Five trial School Streets are now in place.

## Go in North Tyneside

Figures are for 2021/22 academic year to end April

Transport Strategy Data Factsheet 2021/22

# Latest surveys show 73% of school journeys are by sustainable modes (including secondary schools).



### Training / education

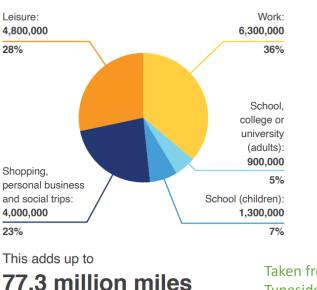
= 210,000 miles a day

- 3,082 school pupils through Go Smarter
- 2,418 received Bikeability Training
- 1,122 received Pedestrian Training course
- 6,535 received Road Safety sessions

### <u>Cycling</u>

Levels of cycling in the borough is 40% ahead of its target cycle growth in 2020/21

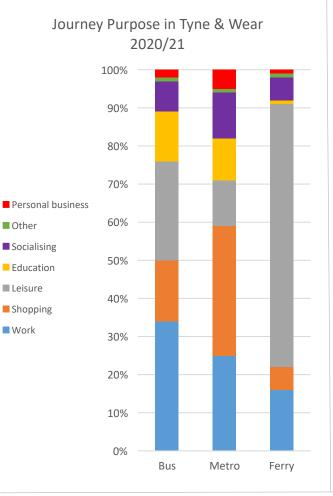
#### Sustrans Regional Cycling Behaviour Survey: 2021: **17.3 million trips**



Taken from Sustrans Tyneside Walking and Cycling Index

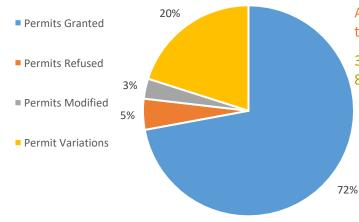


### <u>Travel Trends</u>



### <u>Network Management</u>

Streetworks Permits 2021/22



<u>Investment</u>

Continued investment in town and district centres with major highway works being undertaken at Howard Street and Northumberland Square as part of the North Shields Masterplan.

Full or partial road resurfacing equivalent to 10.25 miles of road carried out in 2021/22.

11 footway improvements delivered in 2021/22.

In 2021/22 there were 12 parking improvement schemes delivered (e.g. double yellow lines etc.) and 15 advisory disabled bays.

There were 12 Road Safety Schemes, 2 Public Transport Schemes and 3 Sustainable Travel Schemes installed in 2021/22.

### Public Transport

287,025 trips on the Ferry in 2021/22.

Approx. 24,291 million trips on the Metro Network in 2021/22.

37% of North Tyneside is within 800m of a Metro Station

839 taxis (hackney carriages and private hire vehicles) registered in North Tyneside

113 locations covered by driver speed feedback sign programme.